

UMPQUA SOIL AND WATER CONSERVATION DISTRICT ANNUAL MEETING MINUTES

September 12, 2024

Directors Present: Chair Nathan Baumgartner

Director Tom Black Director Beth Frakes Director Bob Miller

Staff Present: District Manager/Conservation Planner Rhonda Black

Agencies Present: Natural Resources Conservation Service Assistant State

Conservationist for Field Operations (Basin Team Leader) Central Coast/Upper Willamette and Southwest Basin

Heather Y. Medina Sauceda

Others Present: Kate Baumgartner

MEETING CALLED TO ORDER:

The Chair Baumgartner called the meeting to order at 7:00 p.m.

PRESENTATION OF THE ANNUAL REPORT AND REPORT IN LIEU OF AUDIT:

The District Manager presented the annual report and report in lieu of audit for the year ending June 30, 2024.

ADJOURN MEETING:

Meeting adjourned at 8:06 p.m. by Chair Baumgartner.

Respectfully submitted, Rhonda Black District Manager/Conservation Planner Recorder

Umpqua Soil & Water Conservation District 2024 Annual Report



Your Partner in Conservation Since 1953

- •In the early 1930's parallel with the Great Depression came the ecological disaster known as the Dust Bowl. The Dust Bowl began as a long, severe drought in the Great Plains region causing soil to erode and blow away creating huge black dust storms. Eventually, these dust storm reached the entire nation and dust even sifted onto President Franklin D. Roosevelt's desk from the dust clouds. While soil scientist Hugh Hammond Bennett was testifying on Capitol Hill about the erosion problem he threw back the curtains to reveal a sky blackened by dust. Congress unanimously passed the Soil Conservation Act of 1935 declaring soil and water conservation a national policy and priority. Since ¾ of the land in the United States is privately owned Congress concluded active, voluntary support from landowners would guarantee success of conservation work on private land. Landowners then formed the soil conservation districts in each of their states. The Umpqua Soil & Water Conservation District was established on April 30, 1953.
- •Conservation Districts can be described as the local committee that increases public awareness and participation in resource conservation. Conservation Districts represent cooperators since cooperators are land users who can speak for the land, and develop plans for resource conservation bringing together entities to work on local common conservation problems. Districts identify barriers preventing land conservation and bring proposed solutions to governing bodies. Conservation Districts are best described as the marriage of education, science and technology in agriculture and natural resources at the local level.

Dust storm approaching Stratford, Texas April 1935



Photo Courtesy of: NOAA George E. Marsh Album




Our Location

The Umpqua Soil & Water
Conservation District
boundaries encompass
600,000 acres of
northwestern Douglas County
in the Lower Umpqua
watershed including
Winchester Bay, Reedsport,
Gardiner, Tahkenitch,
Siltcoos, Five-Mile, Smith
River, Scottsburg, Ash Valley,
Elkton, and Kellogg.





Who We Are



A five-member Board of Directors elected in the general election serve without pay to administer District activities.

Directors

- •Zone 1 Thomas Black
- •Zone 2 Bob Miller
- •7one 3 Vacant
- •At-Large 1 Beth Frakes
- •At-Large 2 Nathan Baumgartner

Staff

Rhonda Black – District Manager/Certified Conservation Planner

Meetings are held the second Thursday of the month at 6:30 p.m. The public is welcome and encouraged to attend meetings, which are held on the virtual Go-To-Meeting platform and occasionally in-person with a virtual option.



"The mission of the locally led Umpqua Soil and Water Conservation District is to provide assistance to any individual, group, or agency in applying natural resource conservation practices for the wise use of their natural resources"



Glover Estuary Enhancement Partnership Project

Many estuarine wetlands along the coast have been filled, cleared, diked and drained for agriculture or urban development. Tidal wetlands along the lower Smith River were converted to pastures on 135 acres of the Glover Ranch by building levees, reconfiguring stream channels to ditches and installing tidegates to control the incoming tide.


Partnership for the Umpqua Rivers (PUR), Umpqua Soil and Water Conservation District (USWCD), Oregon Department of Fish and Wildlife (ODFW), Natural Resources Conservation Service (NRCS), National Marine Fisheries Service (NMFS) and the Glover Family are collaborating to complete fish passage, tidal channel work and livestock management needed to improve ecological conditions in the Umpqua Estuary. In the fall of 2023, two failing tidegates were replaced and retrofitted with muted tidegate regulators to increase fish passage. Next, tidal channels will be expanded and/or rebuilt, livestock management fencing and complimentary off-channel water systems will be built, low water fords will be replaced with bridges and tidal channels will be enhanced with native plantings. Muted Tide Regulators will be adjusted at each tidegate to provide 30 flooded acres at each high tide during the winter season and 15 acres during high tides occurring in the summer. Approximately 5.38 miles of livestock fence is proposed to be built 20' from the channel, and over 5,300 native plants will be established along the tidal channels.

This project is located in the tidal wetlands of the Umpqua River Estuary, an area important to ESA listed Oregon Coast coho and eulachon, Chinook salmon, steelhead trout, Pacific lamprey and a variety of other native fish.

On July 31, 2023 Umpqua SWCD organized and hosted a pre-project tour in collaboration with the Partnership for the Umpqua Rivers and the landowner. The tour was held for landowners, Umpqua SWCD staff and Directors, and PUR staff and council members.

Umpqua Soil & Water Pre-Project Implementation Tide Gate Tour







Monday, July 31, 2023

10:00 a.m. – 12:00 p.m.

Meet at Staging Area

Introductions

Informational Talk

Hike to Closest Tide Gate

Return to Staging Area

View New Tide Gates & Culverts Prior to Installation

Questions



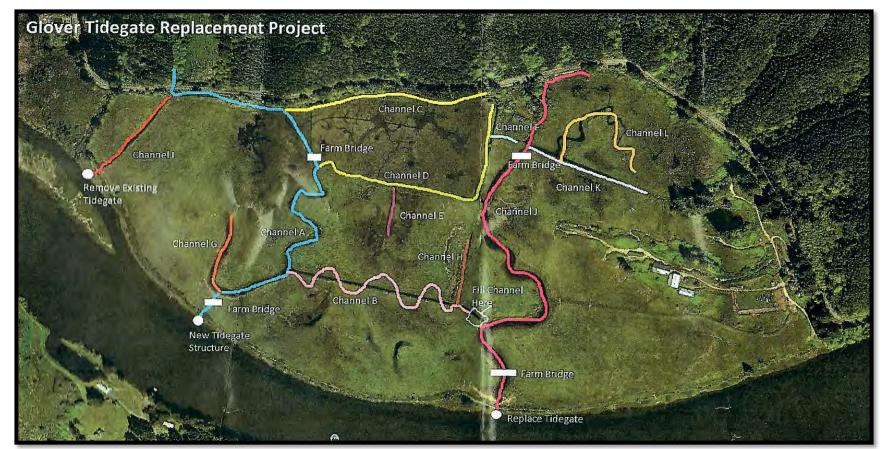
Glover Estuary Enhancement Project Background A timeline of how we got to this point:

- 2008 BLM awards Umpqua SWCD with the Umpqua SWCD Tide Gate Monitoring Cooperative Agreement.
- •2009 Umpqua SWCD sends tide gate survey letter to landowners requesting feedback.
- •2010 Umpqua SWCD begins locating and prioritizing tide gates throughout both river systems and tributaries for future maintenance and replacement with fish friendlier options for interested landowners.
- •2010 Umpqua SWCD assists the Oregon Coastal Management Program with mapping "Tidegates and Dikes of the Umpqua & Smith Rivers" by taking Coastal Fellow Representative to tour river systems.
- •2011 Umpqua SWCD tide gate inventory is completed. Inventories were done by boat from the rivers. Approximately 59 Smith River & 18 Umpqua River tide gates are located. Tide Gate Reports for both the Umpqua & Smith River are completed. Umpqua SWCD prioritization begins. If additional tide gates are found they will be added to the reports and prioritization.
- •2011 Umpqua SWCD holds tide gate tour for agencies to view tide gates with a guided tour by boat from the river.
- •2011 Umpqua Estuary Restoration Partnership (UERP) formed to provide technical assistance from agencies, permitting, and restoration groups to Umpqua SWCD and watershed councils for continued tide gate prioritization. The group's objective is to, "Sustain active productive agricultural lands in balance with lands suitable as estuaries for the benefit of aquatic habitat." Tide gate matrix is started to add additional levels of prioritization including information from "Tidal Wetland Prioritization for the Umpqua River Estuary" by Laura Brophy, which is a wetland assessment, along with ODFW fish passage and spawning habitat information, and beneficial impacts such as rearing potential and seasonal water availability. Cultural resources and benefits are also included.
- •2013 Umpqua SWCD designates Oregon Department of Agriculture (ODA) Focus Area to focus on tide gates on agriculture lands on portions of Lower Smith River and Otter Slough/Brainard Creek.
- •2014 Memorandum of Understanding is signed between Umpqua SWCD and Partnership for Umpqua Rivers to work on tide gate projects and related grants and projects as a joint effort.
- •2014 Umpqua SWCD applies for an Oregon Watershed Enhancement Board (OWEB) Technical Assistance Grant to fund landowner outreach, education, project design and engineering, to continue the prioritization process, and for staff time for Umpqua SWCD and PUR. The OWEB grant "Umpqua Estuary Tidegate Prioritization & Landowner Identification" is awarded to Umpqua SWCD and work continues with partners. Additional prioritization occurs, and meetings with interested landowners begins.
- •2015 UERP tide gate tour hosted by Umpqua SWCD for NRCS engineering staff and partners (NRCS, BLM, USFWS, ODFW, NOAA Fisheries, and PUR).
- •2016 Mr. Glover invites Umpqua SWCD and PUR to visit his ranch to learn more about the tide gate program.
- •2018 PUR applies to OWEB for a Technical Assistant Grant for design, engineering, permitting, and staff time for PUR and SWCD. The OWEB grant "Glover Tidegate Replacement and Channel Re-meander" is awarded to PUR.
- •2018 South Coast Tide Gate Collaborative Group formed to combine tide gate efforts among cooperating agencies along the entire south coast.
- •2019 PUR applies to OWEB for a Restoration Grant to fund replacement of 2 failing tide gates in order to increase fish passage, upgrade tidal channels where needed, build livestock grazing management fencing and off-channel water systems, replace low water fords with 4 bridges, and enhance channels with native plants. Muted Tide Regulators will be adjusted at each tide gate to provide a designated number of flooded acres at high tide in the winter and a designated number of acres during high tides in the summer. Approximately, 5.38 miles of livestock fence will be built 20' from the channel, and 5,300 native plants planted along channels. The Umpqua River Estuary is important for Oregon Coast coho and eulachon, Chinook salmon, steelhead trout, Pacific lamprey. Funds will be used for project management, contracted services including tide gates, fence materials, staff time for PUR/Umpqua SWCD, and PUR administration. The OWEB grant "Glover Estuary Enhancement" is awarded to PUR.
- •2021 Natural Resources Conservation Service (NRCS) creates "Technical Note 29: General Design Guidelines for Tide Gates" based off of data from UERP group, meetings with NRCS engineering staff, and contracted engineering and design personnel. This becomes part of their "Field Office Technical Guide" or FOTG.
- •2023 PUR completes permit process, construction of tide gates by contractor is completed. Tide gates, culverts, and bridge materials are delivered to staging site. Tide gate implementation pre-project tour scheduled. Work to begin first week of August. Tidegates installed September 2023.



Glover Estuary Enhancement - Informational Map:

The original plan with Mr. Glover's property was a holistic approach for obtaining both an improved ranching system for hay land and pasture forage production while addressing fish passage and juvenile salmonoid wintering habitat. The bonuses would be improved water quality and water quantity along with livestock rotational grazing with less mud in the winter and reduced potential for soil compaction. Native plantings would increase wildlife habitat.





Glover Estuary Enhancement Project – Information:

Of course, there were some steps to follow to get where we needed to be:

- Grants
- Water Management Plan
- Cooperator Agreement
- Conservation Farm Plan
- Designs
- Engineering
- Permits
- Tidegates
- Bridges
- Planting Plan
- Fencing Plan
- Livestock Watering Plan



March 2023 – Tide gates constructed at Nehalem Marine and ready for delivery to the Glover Ranch.



Glover Estuary Enhancement Project – Information:





Items Delivered to staging area at the Glover Ranch:

Top Left: 05/16/2023 – Tidegates & MTRs Top Right: 05/25/2023 – Culverts for Tidegates Bottom Left: 06/08/2023 – Concrete Bridge Materials





Glover Estuary Enhancement Project – Pre Project Implementation Tour:



GLOVER ESTUARY ENHANCEMENT

PRE-PROJECT TIDE GATE TOUR

About the Tour:

Umpqua Soil & Water Conservation District and the Partnership for Umpqua Rivers invite you to our pre-project tide gate tour!

We are ready to begin replacement of 2 tide gate structures at the Glover Estuary Enhancement site on Lower Smith River.

We will be providing an informational talk, followed by a walk out to the project site to view the closest tide gate set for removal and see the new tide gate structures that will be replacing the old tide gate structures.

For more information, or with questions, contact Rhonda Black at Umpqua SWCD at (541) 662-1341 or by email at rhonda@umpquasoilandwater.com.

Are you interested in replacing old, undersized, or failing tide gates at your property?

Then join us for this tour!

When: Monday, July 31, 2023

Time: 10:00 a.m. until

Where: 4859 Lower Smith River Road, Reedsport, OR 97467.

<u>Parking is limited</u>. Consider carpooling.

Signage at Gate Entrance!







Glover Estuary Enhancement Project – Tidegate Installations:





September 2023 – One tide gate & culvert being moved to the installation location.

September 2023 – One of the double tide gates & culverts being moved to the installation location.



Glover Estuary Enhancement Project – Tidegates Installation Post Construction Meeting:





September 2023 – Single tide gate and culvert installation.

October 2023 – Post construction meeting at the single tide gate site.

Clockwise from front:

Umpqua SWCD Director Tom Black, Landowner Cliff Glover, PUR Project Manager Suzanna Nordhoff, PUR Executive Director Kevin Keller, Contractor Leo Kuntz, and Engineer Don Porior.



Glover Estuary Enhancement Project – Tidegates Installation Post Construction Meeting:



September 2023 – Double set of tide gates in process of being installed.

Interior view of MTR System with walkway installed on the left, and tide gate culverts on right.



Glover Estuary Enhancement Project – Tidegates Installation Post Construction Meeting:



Interior view of MTR System with walkway installed on the left, and tide gate culverts installed on right.

Tide gate Contractor, Engineer, Project Manager, and PUR Executive Director standing on dike on top of tide gate.



Reviewing Project.

From left: Umpqua SWCD Director Tom Black, Landowner Cliff Glover, Contractor Leo Kuntz, Engineer Don Porior, PUR Executive Director Kevin Keller, and Project Manager Susanna Nordhoff.



Tidegate Information

Side Hinge Tide Gates with Muted Tide Gate Regulators:

From Nehalem Marine Manufacturing:

"The goal of the MTR is to maximize both quantity and quality of fish passage, improve interior water quality, restore the juvenile habitat range. Current land use is a huge factor so the design goal in many cases is to allow maximum restoration values that remain compatible with current land use.

- Traditional tide gates featured heavy wooden or metal top hinge doors that even when open pose a formidable barrier to fish passage and no tidal exchange. By design they are DEFAULT CLOSED. They remain firmly closed until substantial differential levels force them open. This means for example, during dry seasons, there may be long periods with no fish passage. A huge improvement came with the MTR because these systems become DEFAULT OPEN. This means the system will normally be in an open condition, providing tidal exchange and fish passage, any time the interior water level permits it. Much of the improvement is obtained by providing an auxiliary source of energy to open the gate even during times of very small or absence flows. This energy is derived from a weighted float tank (modulator) falling. In many cases the MTR will actually force the door open against a small head creating an additional tidal exchange.
- The MTR is revolutionary and exclusive because gate control is dependent on the INTERIOR LEVEL. All attempts at tide gate controllers up to this time were dependent on EXTERIOR LEVELS. Exterior levels are highly dynamic and using them to control tide gates normally ends in restoration levels being compromised. Interior level precise control allows the highest level of restoration allowed by the current interior land use. Of course the highest level of restoration is always obtained by FULL reconnection but in most cases infrastructure and development will not allow that. At this time the MTR represents the highest level of fish passage and restoration short of reconnection.
- The MTR opens the tidegate through a series of linkages which move as a reaction to the modulator (float tank)
 rotating downward. Likewise, when the modulator rotates upwards (due to the rising interior water level) these
 linkages close the tidegate."
- More information can be found at http://www.nehalemmarine.com



Tidegate Information

Side Hinge Tide Gates with Muted Tide Gate Regulators:





Exterior (river side) of single tidegate structure shown with a side opening tidegate & muted tidal regulator (MTR).

Glover Ranch 01/19/2024 during high water event.

Interior (field side) of double tidegate and culvert structure shown with MTR installation on interior.

Glover Ranch 01/19/2024 during high water event.



Oregon Watershed Enhancement Board Small Grant Program:

From OWEB:

"The Small Grant Program enables landowners across the state to contribute to the <u>Oregon Plan for Salmon and Watersheds</u> and the <u>Oregon Conservation</u>

<u>Strategy</u> by committing "small acts of kindness" on their properties for the benefit of water quality, water quantity, and fish and wildlife. From planting native plants along stream sides to reducing sedimentation and erosion from upland farms and ranches, citizens everywhere can make a difference."

"The Small Grant Program is an easy-to-engage-in, competitive grant program that awards up to \$15,000 for on-the-ground restoration projects principally carried out on private lands across Oregon. This program responds to a need for local decision-making about watershed restoration opportunities on a shorter timeframe than is available under OWEB's regular grant program."

Umpqua SWCD participates in several OWEB Small Grant Teams, and submits grant application to the Umpqua 7 Team in Douglas County. Membership includes both Umpqua and Douglas SWCDs, Watershed Councils, and the Confederated Tribes.



OWEB Small Grant – Providence Creek Runoff Management & Heavy Use Area:

This project is an Agriculture water quality project being implemented to protect the adjacent streams, including Providence Creek and the Umpqua River Estuary by addressing roof runoff and providing for an additional heavy use area to hold livestock during the wet season on the Oregon Coast. While protecting salmon and other wildlife, this project will also reduce mud around the barn and provide a better environment for livestock during the winter, or anytime an area to remove livestock from fields may be needed. The landowner has worked with Umpqua SWCD and OWEB in the past by



Program to build a livestock exclusion fence. The landowners also put in this heavy use area on their own in 2011 (shown left). This project will increase the size of the current heavy use area, which proved to be undersized for the amount of cattle being maintained over the winter, while also providing for gutters and downspouts on the barn to reduce the amount of runoff near the barn and livestock areas.



OWEB Small Grant – Providence Creek Runoff Management & Heavy Use Area:





The previous gutter configuration was inadequate for the length of the barn (100'x84'), lacked downspouts, which couldn't keep up with the large capacity of water produced by coastal rain events.



OWEB Small Grant – Providence Creek Runoff Management & Heavy Use Area:

Heavy duty gutters and downspouts being installed on livestock barn. This installation will reduce runoff by sending clean downspout water to an underground pipeline which will be piped to an existing infiltration area.







OWEB Small Grant – Providence Creek Runoff Management & Heavy Use Area:

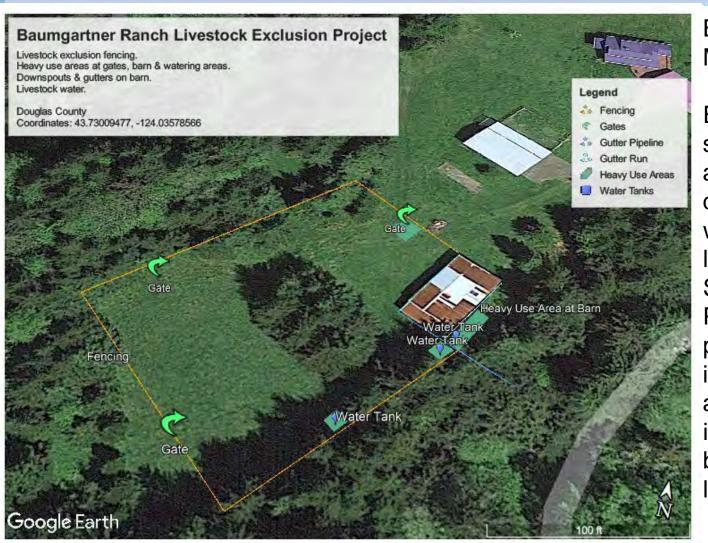
Stockpiling gravel for extension of heavy use area and grading area where heavy use area extension will be located. As soon as the area is finished being graded and slightly sloped, geotextile fabric will be laid down, at least 6" of gravel will be laid over that, and compacted. The landowner plans on fencing the entire heavy use area (old and new) in order hold livestock in area overwinter in order to protect pastures and water quality.







OWEB Small Grant – Baumgartner Ranch Livestock Exclusion:



Baumgartner Ranch Map

Each small grant starts with an agriculture water quality plan being written for the landowner by Umpqua SWCD's Conservation Planner. This plan provides cost benefit information, mapping, and AgWQ practice information which can be helpful to the landowner.



OWEB Small Grant – Baumgartner Ranch Livestock Exclusion:



Similar to the Providence Creek Project, the Baumgartner Ranch Livestock Exclusion Project seeks to protect water quality by addressing agriculture water quality issues and implementing best management practices. This project includes installing gutters, downspouts, and a pipeline to send clean downspout water to an underground pipeline which will be piped to an existing infiltration area. In addition, the project includes off stream livestock watering facilities, along with heavy use areas at the barn for holding livestock, at watering facilities and gateways to reduce mud at these heavily used areas by livestock and people. This project also serves to protect portions of the property enrolled in the Conservation Reserve Enhancement Program.



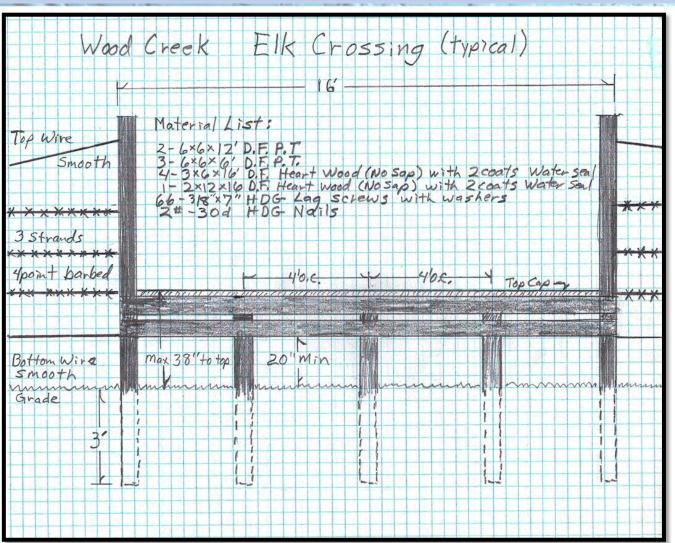
OWEB Small Grant – Parent Ranch Livestock Exclusion Fencing Project Phase 1:

The Parent Ranch Livestock Exclusion Project addresses the needs of the producers and their agriculture property while additionally addressing increased elk encroachment. The project also addresses water quality issues in order to protect the nearby Providence Creek and Umpqua River Estuary.

In order to protect water quality and maintain livestock and pasture health, the landowner requested technical assistance for the purchase and installation of livestock exclusion fencing with the addition of an "Elk Jump Crossing" to provide the local elk herd ingress and egress to and from the livestock fields, which will reduce the chance of damage to the livestock fences by the elk while at the same time reducing erosion where this elk trail is into the field as the "Elk Jump Crossing" has livestock heavy use areas included with the "Elk Jump Crossing" site. Heavy use areas will be installed at the gates will also be implemented to reduce mud and increase footing at these high use areas. The pasture currently has an off-stream watering system in place. This project will be started as "Phase 1" and is projected to have at least three phases in order to implement the entire fencing and "Elk Jump Crossings" at the property. This project includes livestock exclusion fencing, heavy use areas at gates, and an Elk Jump Crossing with heavy use areas to provide the local elk population a less damaging way to access the field without damaging themselves or the fences while at the same time keeping livestock contained within in the field and out of the riparian area.



OWEB Small Grant – Parent Ranch Livestock Exclusion Fencing Project Phase 1:



The project included one elk jump crossing. The landowners are concerned for the elk and wanted to be sure the elk had plenty of locations to cross the fence. Therefore, the landowners, on their own, added an additional two elk jumps into the project, bringing the elk jumps up to three for the project. The landowner has already witnessed elk using the jumps as well as deer.

Umpqua SWCD, working with Coos SWCD received permission to use the elk jump design created by Mark Villers.



OWEB Small Grant – Parent Ranch Livestock Exclusion Fencing Project Phase 1:



Prior to new fencing and elk jump structures being installed.

Temporary electric fencing that the elk continuously tore down. Previously, there was permanent electric fencing, but without the elk jump structures, the elk tore that down as well.

Cattle in field near barn.



OWEB Small Grant – Parent Ranch Livestock Exclusion Fencing Project Phase 1:



Stream channels to be protected by livestock exclusion fencing.



Elk in adjacent field. Phase 2 of the project will occur at portions of this location with additional livestock exclusion fencing and elk jump structures.



OWEB Small Grant – Parent Ranch Livestock Exclusion Fencing Project Phase 1:

Newly implemented gates and fencing in field.

Gravel ready to be placed at gates and elk jump crossings.



OWEB Small Grant – Parent Ranch Livestock Exclusion Fencing Project Phase 1:



Elk Jump Structure in field where elk trail is located.

Fencing portion of the project is complete.



OWEB Small Grant - Parent Ranch Livestock Exclusion Fencing Project Phase 1:



Our Projects - Community Partnerships

Providence Creek Tidegates:







Umpqua SWCD approached the Port of Umpqua Commission after local agriculture landowners affected by the Providence Creek Tidegates voiced their concerns about the condition of the tidegates. Umpqua SWCD decided it was time to address the situation. Following one of the presentations the SWCD provided to the Port, the City Manager of Reedsport added onto the information describing how the tidegates are also important to the City of Reedsport for flood control. The SWCD reached out to Ruwaldt Consulting and hired the firm to provide additional support to both the SWCD and the Port. The SWCD and Port signed onto a Memorandum of Understanding in January of 2024 to work mutually to address the Providence Creek Tidegates. The SWCD wrote a grant, which the Port to submitted to Business Oregon, seeking technical assistance funding through the levy program for design, engineering, public outreach, and additional grant writing in order to begin the tidegate replacement process.

Our Projects - Community Partnerships

Leeds Island City Park:

Umpqua SWCD approached the landowner of Leeds Island and asked the landowner if the landowner was still interested in selling the property for restoration, and we found that "yes" was the answer. The landowner has been trying to sell the property for several years now. Umpqua SWCD hired Ruwaldt Consulting to facilitate the process.

- The City of Reedsport considered buying the property several years ago.
- Restoration potential is great with Providence Creek tidegate replacement.
- Umpqua SWCD approached the Reedsport City Manager who set up a meeting where
 Umpqua SWCD presented information about the proposed project to the Parks and
 Beautification Committee who approved the SWCD's proposed plans for the property. Next the
 SWCD presented the information to the Reedsport City Council during a work session, followed
 by an additional presentation at a later time during a City Council meeting where the SWCD
 received approval from the Council to move forward with the project.
- Grant funding will be required to acquire the 220 acres of property from the current landowner.
- After acquisition, Umpqua SWCD will design and implement a full restoration of the property, with guidance from the City and Public.
- A dike trail will be cleared along the perimeter.
- Parking lot at the access point.
- Other things as the community desires.
- 65% of Umpqua Estuary wetlands have been lost
- Site is currently grazed



Our Projects – Community Partnerships

Leeds Island City Park:

- Salmon and other fish, migratory and resident birds, and other wildlife rely heavily on estuary wetlands for survival
- Park will provide an addition recreation area for residents for walking, birdwatching, relaxing, and sightseeing. Possibility of equestrian and bicycle use.
- Umpqua SWCD will write all grants
 - City will be grantor for Parks & Rec grant
- Umpqua SWCD and City will develop a management plan and delegate duties as appropriate
- Timeline:
 - Apply for Technical Assistance Funding (Planning)
 - Apply for Parks & Rec funding (Acquisition)
 - Public Meetings to discuss park design
 - Apply for Restoration funding
 - Restoration construction
 - Grand Opening



Leeds Island pastureland.



Our Projects - Community Partnerships

Leeds Island City Park:



Our Projects - Community Partnerships

Leeds Island City Park:





Community Partnerships – Instruction

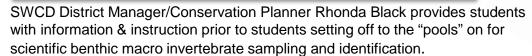


Tsalila Education Days:

Funded through the U.S. Forest Service the District is able to reach out to students by providing hands on training about benthic macro invertebrates and how these little creatures are indicators of water quality and stream health. Working in cooperation with the Umpqua Discovery Center, USFS, and the Confederated Tribes of the Coos-Lower Umpqua-Siuslaw Band of Indians for this annual

event each year.









3rd Grade Students from Douglas, Coos, Curry, and Lane County schools learning about benthic macro invertebrates at the "Bug Zone" during the Tsalila Festival.



Umpqua Estuary Restoration Partnership

Culvert Missing Tide Gate



Tide Gate & Culvert in Good Condition

Beginning in 2011 and funded by a BLM RAC grant the District began locating and prioritizing tidegates throughout the District for future maintenance and replacement with fish friendlier options for interested landowners. The inventory is now complete with prioritization continuing through the UERP Partnership – a group consisting of interested agencies who provide technical assistance to the Umpqua SWCD and watershed councils involved with tidegates.





Umpqua Estuary Restoration Partnership – UERP

UERP's Objective Goals:

"Sustain active productive agricultural lands in balance with lands suitable as estuaries for the benefit of aquatic habitat."



UERP Tidegate Tour – Umpqua & Smith Rivers

As the District moved forward locating tidegates the prioritization process it became apparent additional input was needed through local partners. The District helped form the Umpqua Estuary Restoration Partnership and continues as the lead organization.

In April 2014 a Memorandum of Understanding was signed into effect between the District and the Partnership for the Umpqua Rivers to work on tidegate projects and related grants projects as a joint effort and a Technical Assistance Grant was submitted to the Oregon Watershed Enhancement Board for outreach, education, to continue the prioritization process, and for engineering.

UERP consists of members with representatives from Umpqua Soil and Water Conservation District, Natural Resources Conservation Service, Partnership for Umpqua Rivers, Smith River Watershed Council, Confederated Tribes of the Coos, Siuslaw, and Lower Umpqua Band of Indian Tribes, National Marine Fisheries, Oregon Department of Fish and Wildlife, Bureau of Land Management, United States Forest Service, Oregon Department of Agriculture, Oregon Department of State Lands, and the U.S. Army Corps of Engineers. The team meets to prioritize tidegates for replacement, repair, or removal using a variety of data based factors. The team provides technical assistance, funding options, and oversight for tidegates in the Umpqua Estuary.

Funding & Agriculture Water Quality



Learn more about the AgWQ Program by going to:

https://www.oregon.gov/oda/progr
ams/NaturalResources/AgWQ/Pages
/AgWQPlans.aspx

Oregon Watershed Enhancement Board (OWEB) District Capacity Grant


Umpqua Soil & Water Conservation District receives funding through a capacity grant similar to those obtained by Watershed Councils.

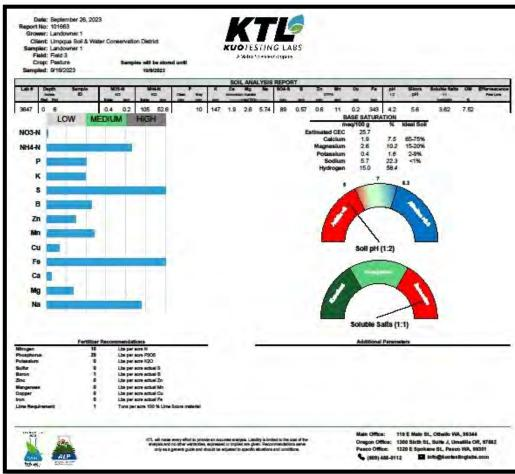
This capacity grant provides funding for the SWCD to work with landowners to conserve natural resources and lend support to the Oregon Department of Agriculture (ODA) Agriculture Water Quality Management Program (AgWQ).

With this grant the SWCD is able to provide technical assistance to land managers/producers within the district for implementing Agriculture Management Practices to improve agriculture water quality in their daily farming/ranching operations, no matter how large or small the operation may be.



Soil Testing is a service the District provides to area residents. By testing soil residents know how much fertilizer and what kind of fertilizer they need to amend their soil with reducing over-fertilization and the risk of having excess fertilizer wash into rivers and streams. Soil testing is funded by ODA.








Partnership with Oregon State University:

Manure Management Farm Tour and Soil Health Workshop



Free Farm tour for livestock producers

This farm tour will be highlighting improved heavy use areas for livestock. If you are interested in improving your livestock pastures, working facilities, and barn entrances while preventing soil erosion, you won't want to miss this! During the tour, we will see improvement practices (Including pictures of before and during) and learn about programs available to producers to share the cost of land improvements for your operation. Parking is limited, consider carpooling.

Contact Logan Bennett for questions: logan.bennett@oregonstate.edu (541) 236-3015

Oregon Stat University

August 4th, 2023 10:00 am-12:00 pm Meet at the OSU Extension office

1134 SE Douglas Ave

Registration required Space is limited, register now!


How to Register online: https://beav.es/iHt call (541) 672-4461 or click on the QR code Registration will end on July 28th.











yard garden, soil management is critical for crop production and longevity of your land. In this workshop, participants will learn how to manage their landscape to maximize their goals. Participants will learn about long-term management for soil sustainability, using fertilizers and pesticides, and improving soil

Contact Logan Bennett for questions: logan.bennett@oregonstate.edu

Oregon State University

Extension Service **Douglas County**

(541) 236-3015

Cost: \$10 How to Register online: https://beav.es/iHt call (541) 672-4461 or click on the QR code

Registration will end on January 15th.

10:30 am-12:00 pm

Winchester Bay Community Center

635 Broadway Ave.

Winchester Bay, 97467 OR

024. Please contact Logan Bennett, (541) 236-3015,

Funded through the Oregon Department of Agriculture the District was able to provide information directly to landowners in partnership with **Oregon State** University Extension Service Douglas County.

Weed Wrench Loan Program

Originally funded through the BLM RAC the District continues to promote the Weed Wrench Loan Program to District residents. The Weed Wrench is a "woody plant puller" which works by using leverage to remove plants such as scotch broom by the root which is effective and easy to use. The cost is a \$25 refundable fee for 2-weeks use.





Newsletters & Newspaper Articles

The District's Facebook utilizes its guarterly newsletter and local Dunes News newspaper to reach out to the community by providing information to the public about the District along with information about:

- **Fvents**
- Meetings
- **AgWQ Practices**
- **NRCS Information**
- **Grant Opportunities**
- Community Information

UMPQUA

SOIL AND WATER CONSERVATION DISTRICT

P.O. Box 415, Reedsport, Oregon 97467 (541) 662-1341

Email: rhonda@umpquasoilandwater.com

Facebook:

www.facebook.com/UmpquaSoilandWaterConservationDistrict

Quarterly Newsletters – July 2023 through June 2024

Did you know that our Lower Umpqua area has its very own Soil and Water Conservation District?

Soil and Water Conservation District (SWCD) and was been here for almost seventy rthwestern Douglas County which includes the communi Ray Gardiner Smith River

The Umpqua Soil and Wamember board of Directors. on Oregon's general election are your neighbors. Men and and the farmers and ranchers who understand the ecologica relationship of soil, water, plants you. If you are in urban areas are Cliff Glover, Tom Black, vide assistance for back-yard and Bob Miller. Our district has two vacant positions on the board beginning in January trict residents. Yes, I said free Zone 3 and At-Large 1. The Zone 3 position has a 10-acre property and take the sample for you. Samples are sent to a certified lab for analysis and

and management/ownership

requirement within the Zone 3.

being a registered voter, and

area located in the most eastern part of our District (Elkton and

Our area's soil and water con- ing in the district. If interested in manure workshop which will

the information from those

sity Small Farms Program for

vation Planner is Rhonda Black We can also apply for grants and she can provide you with a variety of technical assistance on your behalf. Currently, we have small grants available through our small grant team that is funded by the Oregon options. Do you have a farm or ranch and need help with fencing, livestock watering system and feeding areas? Do you Watershed Enhancement have mud or manure you need funds available for materials and supplies up to \$15,000 for options available for you. Do a two-year period. you have a culvert that needs you are concerned about? We

If you would like to receive our can help with that. How about sletter, it is available both by email and hardcopy that can a tidegate that no longer works the way you want it to? Agair contact us. Umpqua Soil and Water is a non-regulatory agency, which means that when you ask us to come out for a visit, we aren't there for any other reason than to assis

Thursday of each month at 6:30 p.m. Currently our meet ings are held virtually using ar online platform. If you would meetings, they are available to the public. Please contact us for our agenda and meeting

a later date. If you are inter-

da@umpquasoilandwater.com or by telephone at (541) 682-1341. Please follow us on our Facebook page: www.face-



Website

https://www.umpquasoilandwater.com/



The District's new website provides information to the community and will continue to grow with more information over time.

Newsletters, Events, Meetings, AgWQ Practices, NRCS Information

Social Media

https://www.facebook.com/UmpquaSoilandWaterConservationDistrict/



The District's Facebook Page is used to reach out to the community.

- Events
- Meetings
- AgWQ Practices
- NRCS Information
- Community Information
- Other fun stuff

Our Partners

Umpqua Soil & Water Conservation District works with the following organizations to help residents with their conservation needs:

Watershed Councils:

- Elk Creek Watershed Council
- · Partnership for the Umpqua Rivers
- Siuslaw Watershed Council
- Coos Watershed Association

Soil & Water Conservation Districts:

- Douglas SWCD
- Siuslaw SWCD
- Coos SWCD

Stewardship Collaboratives:

- Smith-Umpqua-Dunes Stewardship Collaborative
- Oregon Central Coast Forest Stewardship Collaborative

Weed Management Groups:

- Douglas County Weed Board
- Douglas County Cooperative Weed Management Area
- Gorse Action Group

Partnership Groups:

- Umpqua Oaks Partnership
- Umpqua Native Plant Partnership
- Tsalila Partnership
- Oregon Conservation Education & Assistance Network

Environmental Groups:

The Nature Conservancy

Legislative Groups:

- Oregon Association of Conservation Districts
- Special Districts Association of Oregon
- Oregon Coastal Zone Management Association

Cities:

- · City of Elkton
- City of Reedsport
 - Umpqua Discover Center



Our Partners

Umpqua Soil & Water Conservation District works with the following organizations to help residents with their conservation needs:

Federal Agencies:

- United States Department of Agriculture:
 - Bureau of Land Management
 - Coos Bay District
 - Roseburg District
 - Forest Service
 - Siuslaw National Forest
 - Dunes National Recreation Area
 - Umpqua National Forest
 - Natural Resources Conservation Service
- United States Department of Commerce:
 - National Oceanic & Atmospheric Administration:
 - National Marine Fisheries Service
 - Woods Hole Oceanographic Institution
 - » Center for Marine & Environmental Radioactivity

State of Oregon Agencies:

- · Department of Agriculture
 - Water Quality Program
 - SWCD
- Department of Education
 - Oregon State University
 - Division of Extension and Engagement
 - Douglas County Extension Service
 - » Forestry & Natural Resources
 - » Livestock Forages
 - » Small Farms
- Department of Environmental Quality
- Department of Fish & Wildlife
- Department of State Lands
- Watershed Enhancement Board



Administration

Umpqua Soil & Water Conservation District

For a copy of the District's Audit report please contact Umpqua Soil & Water Conservation District or go to the Oregon Secretary of State Audits Division online at https://sos.oregon.gov/audits/Pages/muniaudits.aspx

OUR VISION STATEMENT

"To be a respected, valued community organization committed to managing a natural resource base for future generations. To ensure sustainable agricultural and forest production, supporting functioning human, wildlife, fish and forest habitat."



Contact Information

Umpqua Soil & Water Conservation District

P.O. Box 415

Reedsport, Oregon 97467

Office: (541) 662-1341

Email: rhonda@umpquasoilandwater.com

Website:

https://umpquasoilandwater.com/

Facebook:

www.facebook.com/UmpquaSoilandWaterConservationDistrict





Elected official's printed name*:

Nathan Baumgartner

Oregon Secretary of State – Audits Division Report in Lieu of Audit

Fiscal year reported (MM/DD/	YYYY):	Final report —	municipality (dissolved	Municipal customer number*:		
First day*: 07/01/2023	ello.	Last day*: 06/30/2024			001298MUNI		
Name of municipality (use	the off	ficial legal name))*:		11/900		
Umpqua Soil and Water	Conse	ervation District					
Mailing address New	or change	e of address			52		
Street or P.O. box*: PO Box 4					The second result		
City*: Reedsport			County*: Doi	uglas	ZIP code*: 97467		
Registered agent (ORS 19	8.340)	New registered					
Name:		Address (street/ci	-	code):			
Rhonda Black		2191 Ranch R			97467		
Officers*							
Name:	Title	e:	- 1	Address (str	eet/city/state/ZIP code):		
Nathan Baumgartner	Ch	air	2	2059 S. Sm	059 S. Smith River Rd, Reedsport, OR 97467		
Tom Black	Dir	ector		2191 Ran	191 Ranch Rd, Reedsport, OR 97467		
Robert Miller	Dir	ector		62 Elk Rid	62 Elk Ridge Forest Rd, Reedsport, OR 97467		
Beth Frakes	Dir	Application for the second sec		2525 Oar	525 Oar Creek Rd, Reedsport, OR 97467		
Fidelity or faithful perfori	nance l	bond (ORS 297.4	135 (2)(c))				
Name of company*: Special D							
Name of person(s) covered*: Na	athan E	Baumgartner, To	m Black, E	Beth Frake	es, Robert Miller		
Amount of coverage (should equ	ial or exc	eed total receipts/rev	venues [Part A	\ total])*: \$2	50,000		
Account balances							
Please list the balances, per you	ır accoun	ting records, as of th	e last day of t	he year repo	orted:		
Cash (from banks, credit u	nions, co	unty/state investmen	t pools, etc.):	\$28,47	\$28,477		
Other assets (from land, b	uildings,	equipment, vehicles,	etc.):	\$0	\$0		
Accounts payable (e.g., to rents, payroll, utilities):					\$1,605		
Long-term debt (from bonds, loans, leases or other outstanding debt):				: \$0	\$0		
By checking this box*, I herek knowledge and belief. Sign (o the information described in t	or type, if	submitted electronic			rue and correct to the best of my cly elected official responsible for		
Elected official's signature:			Date (MM/	DD/YYYY)*:	Title*:		
					Chair		

Phone number*:

(541) 556-9183

Fiscal year reported (MM/DD/YYYY):		Municipal customer number*:	
First day*: 07/01/2023	Last day*: 06/30/2024	001298MUNI	

Budgeted and actual transactions

Note: Budget columns are required if your organization is subject to the requirements of Local Budget Law (ORS 294).

Part A:	General operating fund		Fund: Federal		Fund: State		Totale (estual
Revenues/receipts	Budget	Actual	Budget	Actual	Budget	Actual	Totals (actual columns only)
Property taxes	\$0	\$0	\$0	\$0	\$0	\$0	\$0
Charges for services	\$0	\$0	\$0	\$0	\$0	\$0	\$0
Assessments	\$0	\$0	\$0	\$0	\$0	\$0	\$0
Grants (state and federal)	\$0	\$0	\$9,034	\$1,815	\$139,127	\$145,059	\$146,873
Long-term debt proceeds	\$0	\$0	\$0	\$0	\$0	\$0	\$0
Other revenues	\$1,946	\$1,503	\$0	\$0	\$0	\$0	\$1,503
						Part A total:	\$148,377

Part B:	General operating fund		Fund: Federal		Fund: State		Totale (setual
Expenditures/ disbursements	Budget	Actual	Budget	Actual	Budget	Actual	Totals (actual columns only)
Personal services	\$0	\$0	\$7,207	\$1,707	\$101,159	\$106,456	\$108,163
Material and services	\$0	\$50	\$1,626	\$0	\$17,108	\$14,208	\$14,258
Capital outlay	\$0	\$0	\$0	\$0	\$0	\$0	\$0
Debt service	\$0	\$0	\$0	\$0	\$0	\$0	\$0
Contingencies	\$11,425	\$0	\$0	\$0	\$0	\$0	\$0
Other expenditures	\$0	\$0	\$0	\$0	\$13,860	\$8,881	\$8,881
Part C: Transfers het		3 3 1				Part B total*:	\$131,301

Transfers between funds

Transfer-in	\$ 1,503		\$ 1,503
Transfer-out		\$ 1,503	\$ 1,503

Report summary

Enter total expenditures/disbursements (Part B total†)	\$131,301
Filing fee (see table, right)	\$40

Filing instructions

This report is due within 90 days from the end of your fiscal year. Save a copy for your records. Please submit the completed report and required filing fee to the following address or email:

Secretary of State — Business Services Division

255 Capitol Street NE, Suite 180

Salem, OR 97310

MunicipalFilings.SOS@sos.oregon.gov

Filing fee (per ORS 297.285)

Total expenditures (Part B total†)	Filing fee
\$0-\$50,000	\$20
\$50,001-\$150,000	\$40

^{*}This is a required field.

[†]If total expenditures/disbursements (Part B total, above) exceed \$150,000, the municipality must have an audit or review for this fiscal year (per ORS 297.435).